- Karg, G. and Sauer, A. E., Spatial distribution of pheromone in vineyards treated for mating disruption of the grape vine moth *Lobesia botrana* measures with electroantennograms. J. Chem. Ecol., 1995, 21, 1299–1314.
- Milli, R., Koch, U. T. and de Kramer, J. J., EAG measurement of pheromone distribution in apple orchards treated for mating distribution of *Cydia pomonella*. *Entomol. Exp. Appl.*, 1997, 82, 289– 297.
- 33. Pers, J. N. C. van der and Minks, A. K., A portable electroantennogram sensor for routine measurements of pheromone concentration in greenhouses. *Entomol. Exp. Appl.*, 1998, **87**, 209–215.
- Schutz, S., Weißecker, B., Koch, U. T. and Hummel, H. E., Detection of volatiles released by diseased potato tubers using a biosensor on the basis of intact insect antennae. *Biosens. Bioelectron.*, 1999, 14, 221–228.
- Kaissling, K. E., Sensory transduction in insect olfactory receptors. In *Biochemistry of Sensory Functions* (ed. Jaenicke, L.), Springer, Berlin, 1974, pp. 243–273.
- Wallbank, B. E., Analytical investigation of plant constituents that influence the behaviour of cabbage root fly. Thesis, University of Birmingham, UK, 1972, p. 145.

ACKNOWLEDGEMENTS. The present work was supported by funds from the Department of Biotechnology, Government of India (Project No. BT/PR15258/AGR/05/539/2011). We thank the Director, Central Tuber Crops Research Institute, Bhubaneswar for providing the necessary facilities, and Prof. Michael J. Stout, (Louisiana State University Ag Center, Baton Rouge, LA) for useful comments on an earlier version of this manuscript.

Received 27 November 2014; revised accepted 9 October 2015

doi: 10.18520/cs/v110/i5/902-908

Distribution and conservation status of the caenophidian snake, *Xylophis captaini* Gower & Winkler, 2007 in the Western Ghats, India

Subramanian Bhupathy^{1,#}, V. J. Jins^{1,*}, Santhanakrishnan Babu¹ and Joyce Jose²

 ¹Sálim Ali Centre for Ornithology and Natural History, Anaikatti (PO), Coimbatore 641 108, India
 ²Department of Zoology, St. Thomas College, Thrissur 680 001, India

We update the distribution of the little known Captain's Wood Snake (*Xylophis captaini*) in the Western Ghats, based on new observations and collation of the literature. The Maximum Entropy (MaxEnt) algorithm was used to predict the distribution of the species, which showed potential sites south of 10°N and elevations between 50 and 1000 m amsl. *Xylophis captaini* is listed as 'Least Concern' under IUCN criteria, and we suggest the possible elevation of its status to the 'Near-Threatened' category on account of its narrow distributional range and general lack of data on its ecology. The present study highlights the utility of niche models in assessing the distribution of cryptic and little known species in biodiversity-rich areas such as the Western Ghats.

Keywords: Agasthyamalai Biosphere Reserve, Captain's Wood Snake, ecological niche modelling, endemic species.

THE Western Ghats is one of the 34 global biodiversity hotspots¹. This mountain range has a rich snake fauna with several endemics, but data on their distribution range are mostly scanty. The genus *Xylophis* Beddome, 1878 is endemic to the Western Ghats and currently three species are known. Gower and Winkler described *Xylophis captaini* and provided details on the distribution of this species and its congeners² *X. perroteti* and *X. stenorhynchus* based on examination of specimens deposited in various museums. More recently, *X. captaini* has been reported from Ponmudi Hills, Agasthyamalai Biosphere Reserve (ABR) of Kerala and the Ambadi Estate in Tamil Nadu^{3,4}.

Spatial distributions of species and the factors that regulate them are prerequisites for developing conservation plans. With the support of new algorithms to analyse spatial databases, one can predict the 'ecological niches', or at least the broad-scale spatial aspects of species based on observed occurrences. BIOCLIM⁵, DOMAIN⁶, Genetic Algorithm for Rule-Set Prediction (GARP)⁷, Ecological Niche Factor Analysis (ENFA)⁸ and Maximum Entropy (MaxEnt)⁹ are a few widely used ecological niche modelling approaches. Each algorithm has its merits and limitations in predicting species distribution¹⁰.

Xylophis captaini was suggested to be categorized as 'Least Concern' under IUCN criteria, assuming that its occurrence in a variety of habitats (agricultural fields, plantations and natural forests)², which was also supported by a recent assessment¹¹. In this study, we update the distribution of this little known caenophidian snake based on collation from the literature^{2–4} and new observations in ABR. Furthermore, notes on the habitat, extent of its distribution across elevation and comments on the conservation status of the species are discussed.

We surveyed along the southwestern slopes of the ABR from March 2012 to December 2013 using time constrained visual encounter survey¹². Upon locating *X. captaini* (Figure 1), geo-coordinates (using a Garmin 12 Channel GPS), elevation and forest type were recorded. Snout-vent and tail length were measured using flexible twine and a metal scale (accuracy: 1 mm). Colour, number of ventrals and subcaudal scales were noted in the field and snakes were released at the site of encounter. All individuals were identified based on the taxonomic characteristics provided by Gower and Winkler².

^{*}For correspondence. (e-mail: jinsvj@gmail.com) [#]Deceased on 29 April 2014.

| PeralamattayamIdukki40Plantationref. 2KannamKottayam110Plantationref. 2ChengalamKottayam120Plantationref. 2PunalurKollam110Plantationref. 2PathanapuramKollam40Plantationref. 2MylamKollam30Plantationref. 2Mottal MoodKollam190TeakPreserPoovanathumooduKollam170Evergreen ForestPreserAmmayambalamKollam180Moist Deciduous ForestPreserMunam ChalKollam180Evergreen ForestPreserPerum PadappyKollam170TeakPreserPerum PadappyKollam180Evergreen ForestPreserKambaka ThottamKollam190Moist Deciduous ForestPreserVilakku MaramKollam190Moist Deciduous ForestPreserVilakku MaramKollam190Moist Deciduous ForestPreserVilakku MaramKollam190Moist Deciduous ForestPreserVanchuvamThiruvananthapuram80Plantationref. 2VanchuvamThiruvananthapuram100Plantationref. 2VanchuvamThiruvananthapuram320Plantationref. 2VithuraThiruvananthapuram100Plantationref. 2VithuraThiruvananthapuram980Evergreen ForestPreserVithuraT | ource |
|--|---------|
| KannanKottayam110Plantationref. 2ChengalamKottayam120Plantationref. 2PunalurKollam110Plantationref. 2PathanapuramKollam40Plantationref. 2MylamKollam30Plantationref. 2Mottal MoodKollam190TeakPreserPoovanathumooduKollam190Evergreen ForestPreserMonathumooduKollam190Evergreen ForestPreserMunnam ChalKollam190Evergreen ForestPreserPilekodeKollam180Evergreen ForestPreserPerum PadappyKollam170TeakPreserVilakku MaramKollam190Moist Deciduous ForestPreserVilakku MaramKollam190Moist Deciduous ForestPreserVilakku MaramKollam190Moist Deciduous ForestPreserPalodeThiruvananthapuram80Plantationref. 2CheranikaraThiruvananthapuram100Plantationref. 2PotukaniThiruvananthapuram320Plantationref. 2VithuraThiruvananthapuram320Plantationref. 2VithuraThiruvananthapuram100Plantationref. 2VithuraThiruvananthapuram980Evergreen ForestPreserBonacaudThiruvananthapuram900Agricultural areaPreserBonacaudThiruv | t study |
| ChengalamKottayam120Plantationref. 2PunalurKoltayam110Plantationref. 2PathanapuramKollam40Plantationref. 2MylamKollam30Plantationref. 2Motal MoodKollam190TeakPreserPoovanathumooduKollam170Evergreen ForestPreserMunam ChalKollam180Moist Deciduous ForestPreserMunam ChalKollam180Evergreen ForestPreserPillekodeKollam180Evergreen ForestPreserPerum PadappyKollam170TeakPreserEmpongeKollam180Evergreen ForestPreserKambaka ThottamKollam190Moist Deciduous ForestPreserVilakku MaramKollam190Moist Deciduous ForestPreserVilakku MaramKollam190Moist Deciduous ForestPreserPalodeThiruvananthapuram90Plantationref. 2VanchuvamThiruvananthapuram100Plantationref. 2VanchuvamThiruvananthapuram100Plantationref. 2VanchuvamThiruvananthapuram100Plantationref. 2VanchuvamThiruvananthapuram100Plantationref. 2VithuraThiruvananthapuram100Plantationref. 2VithuraThiruvananthapuram100Plantationref. 2VithuraThiruv | |
| PunalurKollam110Plantationref. 2PathanapuramKollam40Plantationref. 2MylamKollam30Plantationref. 2Mottal MoodKollam190TeakPreserPoovanathumooduKollam170Evergreen ForestPreserAmmayambalamKollam170Evergreen ForestPreserMunam ChalKollam180Moist Deciduous ForestPreserPillekodeKollam180Evergreen ForestPreserPerum PadappyKollam170TeakPreserVilakku MaramKollam180Evergreen ForestPreserVilakku MaramKollam190Moist Deciduous ForestPreserVilakku MaramKollam190Moist Deciduous ForestPreserPalodeThiruvananthapuram80Plantationref. 2VanchuvamThiruvananthapuram90Plantationref. 2VanchuvamThiruvananthapuram100Plantationref. 2VithuraThiruvananthapuram320Plantationref. 2VithuraThiruvananthapuram110Plantationref. 3AthirumalaThiruvananthapuram980Evergreen ForestPreserPodukaniThiruvananthapuram810Semi Evergreen ForestPreserPodiumThiruvananthapuram200Agricultural areaPreserPodiumThiruvananthapuram200Agricultural areaPreser | |
| PathanapuramKollam40Plantationref. 2MylamKollam30Plantationref. 2Mottal MoodKollam190TeakPreserPoovanathumooduKollam170Evergreen ForestPreserAmmayambalamKollam180Moist Deciduous ForestPreserMunam ChalKollam190Evergreen ForestPreserPillekodeKollam180Evergreen ForestPreserPerum PadappyKollam170TeakPreserPerum PadappyKollam180Evergreen ForestPreserVilakku MaramKollam190Moist Deciduous ForestPreserVilakku MaramKollam190Moist Deciduous ForestPreserPalodeThiruvananthapuram80Plantationref. 2CheranikaraThiruvananthapuram100Plantationref. 2VanchuvamThiruvananthapuram320Plantationref. 2VithuraThiruvananthapuram110Plantationref. 3AthirumalaThiruvananthapuram100Plantationref. 3AthirumalaThiruvananthapuram100Plantationref. 3AthirumalaThiruvananthapuram110Plantationref. 3AthirumalaThiruvananthapuram100Plantationref. 3AthirumalaThiruvananthapuram120Agricultural areaPreserPoduaniThiruvananthapuram120Agricultural area | |
| MylamKollam30Plantationref. 2Mottal MoodKollam190TeakPreserPoovanathumooduKollam170Evergreen ForestPreserAmmayambalamKollam180Moist Deciduous ForestPreserMunnam ChalKollam190Evergreen ForestPreserPillekodeKollam180Evergreen ForestPreserPerum PadappyKollam170TeakPreserEmpongeKollam180Evergreen ForestPreserKambaka ThottamKollam210Moist Deciduous ForestPreserVilakku MaramKollam190Moist Deciduous ForestPreserVilakku MaramKollam190Moist Deciduous ForestPreserPalodeThiruvananthapuram80Plantationref. 2CheranikaraThiruvananthapuram100Plantationref. 2VanchuvamThiruvananthapuram100Plantationref. 2VanchuvamThiruvananthapuram320Plantationref. 2VithuraThiruvananthapuram110Plantationref. 3AthirumalaThiruvananthapuram980Evergreen ForestPreserBonacaudThiruvananthapuram810Semi Evergreen ForestPreserPotukaniThiruvananthapuram120Moist Deciduous ForestPreser | |
| Nottal MoodKollam190TeakPreserPoovanathumooduKollam170Evergreen ForestPreserAmmayambalamKollam180Moist Deciduous ForestPreserMunnam ChalKollam190Evergreen ForestPreserPillekodeKollam180Evergreen ForestPreserPerum PadappyKollam170TeakPreserEmpongeKollam180Evergreen ForestPreserKambaka ThottamKollam210Moist Deciduous ForestPreserVilakku MaramKollam190Moist Deciduous ForestPreserVilakku MaramKollam190Moist Deciduous ForestPreserPalodeThiruvananthapuram80Plantationref. 2CheranikaraThiruvananthapuram100Plantationref. 2VanchuvamThiruvananthapuram100Plantationref. 2VanchuvamThiruvananthapuram320Plantationref. 2ChathankoduThiruvananthapuram110Plantationref. 3AthirumalaThiruvananthapuram980Evergreen ForestPreserBonacaudThiruvananthapuram810Semi Evergreen ForestPreserPodiumThiruvananthapuram200Agricultural areaPreserPodiumThiruvananthapuram120Moist Deciduous ForestPreser | |
| PoovanathumooduKollam170Evergreen ForestPreserAmmayambalamKollam180Moist Deciduous ForestPreserMunnam ChalKollam190Evergreen ForestPreserPillekodeKollam180Evergreen ForestPreserPerum PadappyKollam170TeakPreserEmpongeKollam180Evergreen ForestPreserKambaka ThottamKollam210Moist Deciduous ForestPreserVilakku MaramKollam190Moist Deciduous ForestPreserPalodeThiruvananthapuram80Plantationref. 2CheranikaraThiruvananthapuram90Plantationref. 2VanchuvamThiruvananthapuram100Plantationref. 2PotukaniThiruvananthapuram320Plantationref. 2VithuraThiruvananthapuram110Plantationref. 2VithuraThiruvananthapuram110Plantationref. 3AthirumalaThiruvananthapuram980Evergreen ForestPreserPodiumThiruvananthapuram810Semi Evergreen ForestPreserPodiumThiruvananthapuram200Agricultural areaPreserPodiumThiruvananthapuram120Moist Deciduous ForestPreser | |
| AnimayambalamKollam180Moist Deciduous ForestPreserMunnam ChalKollam190Evergreen ForestPreserPillekodeKollam180Evergreen ForestPreserPerum PadappyKollam170TeakPreserEmpongeKollam180Evergreen ForestPreserKambaka ThottamKollam210Moist Deciduous ForestPreserVilakku MaramKollam190Moist Deciduous ForestPreserVilakku MaramKollam190Moist Deciduous ForestPreserPalodeThiruvananthapuram80Plantationref. 2CheranikaraThiruvananthapuram100Plantationref. 2VanchuvamThiruvananthapuram100Plantationref. 2PotukaniThiruvananthapuram320Plantationref. 2VithuraThiruvananthapuram110Plantationref. 3AthirumalaThiruvananthapuram980Evergreen ForestPreserBonacaudThiruvananthapuram810Semi Evergreen ForestPreserPodiumThiruvananthapuram200Agricultural areaPreserAamalaThiruvananthapuram120Moist Deciduous ForestPreser | t study |
| Munnam ChalKollam190Evergreen ForestPreserPillekodeKollam180Evergreen ForestPreserPerum PadappyKollam170TeakPreserEmpongeKollam180Evergreen ForestPreserKambaka ThottamKollam210Moist Deciduous ForestPreserVilakku MaramKollam190Moist Deciduous ForestPreserPalodeThiruvananthapuram80Plantationref. 2CheranikaraThiruvananthapuram90Plantationref. 2VanchuvamThiruvananthapuram100Plantationref. 2VanchuvamThiruvananthapuram320Plantationref. 2PotukaniThiruvananthapuram110Plantationref. 2VithuraThiruvananthapuram110Plantationref. 3AthirumalaThiruvananthapuram110Plantationref. 3AthirumalaThiruvananthapuram200Agricultural areaPreserPodiumThiruvananthapuram200Agricultural areaPreserAamalaThiruvananthapuram120Moist Deciduous ForestPreser | t study |
| PillekodeKollam180Evergreen ForestPreserPerum PadappyKollam170TeakPreserEmpongeKollam180Evergreen ForestPreserKambaka ThottamKollam210Moist Deciduous ForestPreserVilakku MaramKollam190Moist Deciduous ForestPreserPalodeThiruvananthapuram80Plantationref. 2CheranikaraThiruvananthapuram90Plantationref. 2MennookonomThiruvananthapuram100Plantationref. 2VanchuvamThiruvananthapuram100Plantationref. 2PotukaniThiruvananthapuram320Plantationref. 2ChathankoduThiruvananthapuram110Plantationref. 3AthirumalaThiruvananthapuram110Plantationref. 3AthirumalaThiruvananthapuram110Plantationref. 3AthirumalaThiruvananthapuram200Agricultural areaPreserPodiumThiruvananthapuram200Agricultural areaPreser | t study |
| Perum PadappyKollam170TeakPreserEmpongeKollam180Evergreen ForestPreserKambaka ThottamKollam210Moist Deciduous ForestPreserVilakku MaramKollam190Moist Deciduous ForestPreserPalodeThiruvananthapuram80Plantationref. 2CheranikaraThiruvananthapuram90Plantationref. 2MennookonomThiruvananthapuram100Plantationref. 2VanchuvamThiruvananthapuram100Plantationref. 2PotukaniThiruvananthapuram320Plantationref. 2ChathankoduThiruvananthapuram110Plantationref. 3AthirumalaThiruvananthapuram110Plantationref. 3AthirumalaThiruvananthapuram810Semi Evergreen ForestPreserPodiumThiruvananthapuram200Agricultural areaPreserAamalaThiruvananthapuram120Moist Deciduous ForestPreser | t study |
| Perum PadappyKollam170TeakPreserEmpongeKollam180Evergreen ForestPreserKambaka ThottamKollam210Moist Deciduous ForestPreserVilakku MaramKollam190Moist Deciduous ForestPreserPalodeThiruvananthapuram80Plantationref. 2CheranikaraThiruvananthapuram90Plantationref. 2MennookonomThiruvananthapuram100Plantationref. 2VanchuvamThiruvananthapuram100Plantationref. 2PotukaniThiruvananthapuram320Plantationref. 2ChathankoduThiruvananthapuram110Plantationref. 3AthirumalaThiruvananthapuram110Plantationref. 3AthirumalaThiruvananthapuram810Semi Evergreen ForestPreserPodiumThiruvananthapuram200Agricultural areaPreserAamalaThiruvananthapuram120Moist Deciduous ForestPreser | t study |
| Kambaka ThottamKollam210Moist Deciduous ForestPreserVilakku MaramKollam190Moist Deciduous ForestPreserPalodeThiruvananthapuram80Plantationref. 2CheranikaraThiruvananthapuram90Plantationref. 2MennookonomThiruvananthapuram100Plantationref. 2VanchuvamThiruvananthapuram100Plantationref. 2PotukaniThiruvananthapuram100Plantationref. 2ChathankoduThiruvananthapuram320Plantationref. 2VithuraThiruvananthapuram110Plantationref. 3AthirumalaThiruvananthapuram110Plantationref. 3AthirumalaThiruvananthapuram810Semi Evergreen ForestPreserPoduumThiruvananthapuram200Agricultural areaPreserAamalaThiruvananthapuram120Moist Deciduous ForestPreser | t study |
| Vilakku MaramKollam190Moist Deciduous ForestPreserPalodeThiruvananthapuram80Plantationref. 2CheranikaraThiruvananthapuram90Plantationref. 2MennookonomThiruvananthapuram100Plantationref. 2VanchuvamThiruvananthapuram100Plantationref. 2PotukaniThiruvananthapuram320Plantationref. 2ChathankoduThiruvananthapuram110Plantationref. 2VithuraThiruvananthapuram110Plantationref. 3AthirumalaThiruvananthapuram980Evergreen ForestPreserBonacaudThiruvananthapuram810Semi Evergreen ForestPreserPodiumThiruvananthapuram200Agricultural areaPreserAamalaThiruvananthapuram120Moist Deciduous ForestPreser | t study |
| PalodeThiruvananthapuram80Plantationref. 2CheranikaraThiruvananthapuram90Plantationref. 2MennookonomThiruvananthapuram100Plantationref. 2VanchuvamThiruvananthapuram100Plantationref. 2PotukaniThiruvananthapuram320Plantationref. 2ChathankoduThiruvananthapuram110Plantationref. 2VithuraThiruvananthapuram110Plantationref. 3AthirumalaThiruvananthapuram980Evergreen ForestPreserBonacaudThiruvananthapuram810Semi Evergreen ForestPreserPodiumThiruvananthapuram200Agricultural areaPreserAamalaThiruvananthapuram120Moist Deciduous ForestPreser | t study |
| CheranikaraThiruvananthapuram90Plantationref. 2MennookonomThiruvananthapuram100Plantationref. 2VanchuvamThiruvananthapuram100Plantationref. 2PotukaniThiruvananthapuram320Plantationref. 2ChathankoduThiruvananthapuram110Plantationref. 2VithuraThiruvananthapuram110Plantationref. 3AthirumalaThiruvananthapuram980Evergreen ForestPreserBonacaudThiruvananthapuram810Semi Evergreen ForestPreserPodiumThiruvananthapuram200Agricultural areaPreserAamalaThiruvananthapuram120Moist Deciduous ForestPreser | t study |
| MennookonomThiruvananthapuram100Plantationref. 2VanchuvamThiruvananthapuram100Plantationref. 2PotukaniThiruvananthapuram320Plantationref. 2ChathankoduThiruvananthapuram110Plantationref. 2VithuraThiruvananthapuram110Plantationref. 3AthirumalaThiruvananthapuram980Evergreen ForestPreserBonacaudThiruvananthapuram810Semi Evergreen ForestPreserPodiumThiruvananthapuram200Agricultural areaPreserAamalaThiruvananthapuram120Moist Deciduous ForestPreser | |
| VanchuvamThiruvananthapuram100Plantationref. 2PotukaniThiruvananthapuram320Plantationref. 2ChathankoduThiruvananthapuram110Plantationref. 2VithuraThiruvananthapuram110Plantationref. 3AthirumalaThiruvananthapuram980Evergreen ForestPreserBonacaudThiruvananthapuram810Semi Evergreen ForestPreserPodiumThiruvananthapuram200Agricultural areaPreserAamalaThiruvananthapuram120Moist Deciduous ForestPreser | |
| PotukaniThiruvananthapuram320Plantationref. 2ChathankoduThiruvananthapuram110Plantationref. 2VithuraThiruvananthapuram110Plantationref. 3AthirumalaThiruvananthapuram980Evergreen ForestPreserBonacaudThiruvananthapuram810Semi Evergreen ForestPreserPodiumThiruvananthapuram200Agricultural areaPreserAamalaThiruvananthapuram120Moist Deciduous ForestPreser | |
| ChathankoduThiruvananthapuram110Plantationref. 2VithuraThiruvananthapuram110Plantationref. 3AthirumalaThiruvananthapuram980Evergreen ForestPreserBonacaudThiruvananthapuram810Semi Evergreen ForestPreserPodiumThiruvananthapuram200Agricultural areaPreserAamalaThiruvananthapuram120Moist Deciduous ForestPreser | |
| VithuraThiruvananthapuram110Plantationref. 3AthirumalaThiruvananthapuram980Evergreen ForestPreserBonacaudThiruvananthapuram810Semi Evergreen ForestPreserPodiumThiruvananthapuram200Agricultural areaPreserAamalaThiruvananthapuram120Moist Deciduous ForestPreser | |
| AthirumalaThiruvananthapuram980Evergreen ForestPreserBonacaudThiruvananthapuram810Semi Evergreen ForestPreserPodiumThiruvananthapuram200Agricultural areaPreserAamalaThiruvananthapuram120Moist Deciduous ForestPreser | |
| BonacaudThiruvananthapuram810Semi Evergreen ForestPreserPodiumThiruvananthapuram200Agricultural areaPreserAamalaThiruvananthapuram120Moist Deciduous ForestPreser | |
| PodiumThiruvananthapuram200Agricultural areaPreserAamalaThiruvananthapuram120Moist Deciduous ForestPreser | t study |
| AamalaThiruvananthapuram120Moist Deciduous ForestPreser | t study |
| | t study |
| Denner Thimsen the second 150 Maint Deside on Energy Denner | t study |
| Peppara Thiruvananthapuram 150 Moist Deciduous Forest Preser | t study |
| Neelikampara Thiruvananthapuram 120 Plantation Preser | t study |
| | t study |
| Muppathadi Thiruvananthapuram 200 Evergreen Forest Preser | t study |
| Uthiran Chira Thiruvananthapuram 210 Moist Deciduous Forest Preser | t study |
| Aarukani* Kanyakumari 200 Plantation ref. 2 | |

 Table 1. Distribution of Xylophis captaini in the Western Ghats of India; All locations barring *Arukani (Tamil Nadu) are in Kerala state




Figure 1. *a*, Full view of Captain's Wood Snake, *Xylophis captaini*. *b*, Close-up of head and fore body of the species. (Photos: V. J. Jins.)

Known localities of *X. captaini* from the literature^{2–4}, observations by one of the authors (J.J.) in a previous study and data obtained during the present study in ABR were considered for analysis. The Maximum Entropy (MaxEnt) algorithm was applied to predict the extent of geographical distribution of the species using presence-only data⁹. Twenty-five environmental variables were considered for analysis including bioclimatic variables

(extracted from WorldClim dataset), elevation, slope and aspect (from GIS), and MODIS tree, bare and herb cover¹³. Techniques involved in the interpolation of the climatic data are available elsewhere¹⁴. Auto-correlated variables were removed, and only eight uncorrelated variables (altitude, slope, MODIS tree cover, isothermality, precipitation seasonality, mean diurnal temperature range, precipitation of wettest month and precipitation of driest quarter)

CURRENT SCIENCE, VOL. 110, NO. 5, 10 MARCH 2016

| Table | 2. | Environmental | variables | selected | for | modelling | and | their | contribution | to | predicting | the |
|-------|----|---------------|-------------|----------|-------|----------------------|------|--------|--------------|----|------------|-----|
| | | d | istribution | of Xylop | his c | <i>captaini</i> in t | he W | estern | Ghats | | | |

| Environmental variables | Percentage of contribution |
|---|----------------------------|
| BIO15 = Precipitation seasonality (coefficient of variation) | 26.60 |
| BIO17 = Precipitation of driest quarter | 23.50 |
| MODIS Tree cover = percentage of tree cover | 18.00 |
| BIO2 = Mean diurnal range (mean of monthly (maximum temperature – minimum temperature)) | 17.10 |
| Altitude = Elevation from sea level (m) | 13.40 |
| Slope = Degree of flow | 01.40 |
| BIO13 = Precipitation of wettest month | 00.01 |
| BIO3 = Isothermality (P2/P7) (\times 100) | 00.01 |

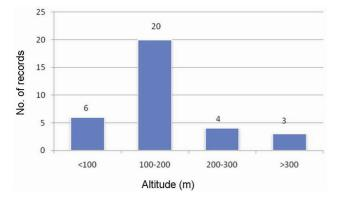


Figure 2. Distributional records for *Xylophis captaini* in various altitudes (in m) of the Western Ghats, India; Number of records = 33; number annotated is number of observations in each altitude category.

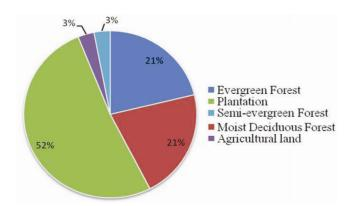


Figure 3. Distribution of *Xylophis captaini* in various habitats of the Western Ghats region, India; Number of records = 33.

were retained for further analysis. A buffer with a radius of 2 km was generated around each occurrence locality. One occurrence location was chosen when there was an overlap with the buffer of another occurrence location. Only points without overlap at 2 km radius were used for model building. MaxEnt has been applied to predict and quantify the extent of suitable habitats available for the species and to estimate the probable distribution of a species across the area of interest, especially the areas not covered during the survey⁹. Elevation of each locality record of the species was derived using a Digital Elevation Model (SRTM) and broad habitat type was identified on the basis of available vegetation maps.

Based on the literature and recent surveys, X. captaini has been reported from about 50 locations in the Western Ghats and among them, 33 were more than 2 km away from each other. All these distributional records lie within five districts of Kerala and one from the Kanyakumari district of Tamil Nadu (Table 1). Among them, 16 (50%) were from the Thiruvananthapuram district alone, and all of them were from the windward side of the hill range. The known elevation range of the species is 50-1000 m amsl, and a few specimens have been found on the plains, i.e. away from hills. From the available data, it appears that this species is predominantly distributed in low altitude (<200 m), i.e. 20 (61%) of 33 records (Figure 2). Xy*lophis captaini* has been reported from various habitats; agricultural fields and plantations to natural forests. In natural forests, the species was observed in moist deciduous, semi evergreen and evergreen forests (Figure 3). It was found in loose soils, under boulders, fallen trees and in leaf litter².

The distribution of *X. captaini* was predicted with eight environmental variables (two topographic, one vegetation type and five bio-climatic variables). The area under the receiver operating characteristic (ROC) curve value was higher (mean = 0.991), indicating that the model distribution was not random. The precipitation seasonality has the highest predictive gain when used in isolation and it appears to be the most important variable for the predicted model. The model also strongly associated with the precipitation of driest quarter and MODIS tree cover. Climatic and topographic variables such as altitude and mean diurnal temperature range have also contributed to the predicted model (Table 2).

The MaxEnt model showed the predicted distribution of *X. captaini* to be south of Thodupuzha (09°58'N, 76°38'E Vazhakulam, Ernakulam district) of Kerala (Figure 4). There is a high probability of its occurrence at unsampled locations in the Kanyakumari and Tirunelveli districts in Tamil Nadu, especially in Kalakad–Mundanthurai Tiger Reserve and east of Aryankavu Pass. The

RESEARCH COMMUNICATIONS

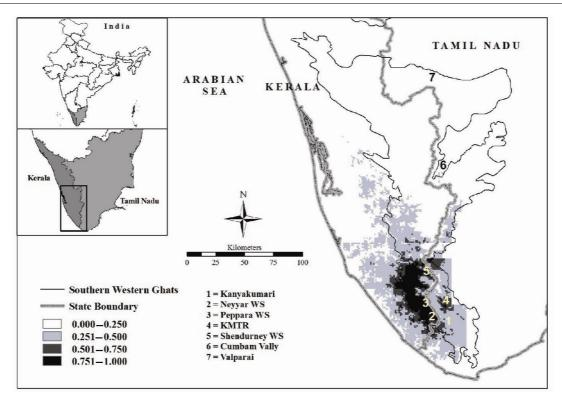


Figure 4. Distribution of *Xylophis captaini* as predicted by Ecological Niche Modeling (Maximum Entropy algorithm); 1, Kanyakumari Wildlife Sanctuary; 2, Neyyar Wildlife Sanctuary; 3, Peppara Wildlife Sanctuary; 4, Kalakad–Mundanthurai Tiger Reserve; 5, Shendurney Wildlife Sanctuary; 6, Cumbam Valley; 7, Valparai.

estimated potential area of the species distribution (10 percentile training presence -0.181) is about 3900 sq. km. Even though the predicted area of distribution of this species is narrow, it is reported to be locally common².

The higher contribution of variables such as precipitation seasonality (26.60%) and precipitation of driest quarter (23.50%) shows that, rainfall might be the major regulating factor for the distribution of the species (Table 2). From the available data, the high sighting frequency of the species is recorded from lowlands (<300 m) and human modified habitats, which is probably due to higher sampling intensity and focused survey techniques. However, the present analysis showed that the major proportion of high probability sites is within the protected area network. Hence, the species may have pristine areas in its distribution range. Further studies covering protected area network in the southern Western Ghats would provide more insights into the status and distribution of this species in its predicted range.

It is reported that X. stenorhynchus is similar to X. captaini². Including a museum record of X. indicus (BMNH 78.8.2.1), a junior synonym of X. stenorhynchus^{15,16}, is represented by only a few precise and authentic locality records, i.e. forests of Cumbam Valley (~1200 m), in Theni district and Paralai, Valparai (1200 m amsl, Coimbatore district) of Tamil Nadu. The report of X. stenorhyn*chus* from Nedumangad near Thiruvananthapuram during 1888–95 (ref. 17) needs to be examined, which is likely to be *Xylophis captaini*. The distribution range of *X. stenorhynchus* (Cumbam Valley and Valparai) is disjunct from the predicted range of *X. captaini* (Figure 4). From the available data^{2,15,16,18}, it appears that the three species of *Xylophis* of the Western Ghats are spatially segregated; *X. perroteti* (higher elevation >1500 m, plateau, largely north of Palghat gap), *X. stenorhynchus* (1200–1500 m, possibly on the eastern slopes of the mountains from south of Palghat Gap) and *X. captaini* (50–1000 m, western slope, south of Idukki district, Kerala).

The data with respect to population status and extent of distribution of *X. captaini* are scanty. About 900 person hours of searching in 20 months in ABR yielded eight sightings (about one snake per 110 person hours of search). *Xylophis captaini* is listed as 'Least Concern' under IUCN criteria¹¹. Currently, *X. captaini* is known only from three protected areas in Kerala (Neyyar, Peppara and Shendurney Wildlife Sanctuaries) and potentially in Kanyakumari Wildlife Sanctuary and Kalakad-Mundanthurai Tiger Reserve in Tamil Nadu. The extent of occurrence of the species is estimated to be 3153 sq. km, which qualifies 'criteria-B1' of the 'Vulnerable category' under IUCN Red List of Threatened Species (criteria: B1 – extent of occurrence less than 20,000 sq. km + B2 – area of occupancy less than 2000 sq. km). The area of

RESEARCH COMMUNICATIONS

occupancy of the species is not quantified due to the poor survey effort across its distribution range. However, considering the low extent of predicted suitable sites (3900 sq. km), pending data on sub-criteria such as fragmentation and, decline in the area of its occurrence and occupancy, we propose its placement in 'Near-Threatened' category.

- Myers, N., Mittermeir, R. A., Mittermeir, C. G., Da Fonesca, G. A. and Kent, J., Biodiversity hotspots for conservation priorities. *Nature*, 2000, 403, 853–858.
- Gower, D. J. and Winkler, J. D., Taxonomy of the Indian snake *Xylophis beddome* (Serpentes: Caenophidia), with description of a new species. *Hamadryad*, 2007, **31**, 315–329.
- Chandramouli, S. R. and Ganesh, S. R., Herpetofauna of southern Western Ghats, India-Reinvestigated after decades. *Taprobanica*, 2010, 2, 72–85.
- Ganesh, S. R, Chandramouli, S. R. and Gowri Shankar, P., Record lengths of two endemic caenophidian snakes from the Western Ghats Mountains, India. *Hamadryad*, 2012, 36, 44–46.
- Busby, J. R., BIOCLIM a bioclimatic analysis and prediction system. In *Nature Conservation: Cost Effective Biological Surveys and Data Analysis* (eds Margules, C. R. and Austin, M. P.), Canberra, CSIRO, 1991, pp. 64–68.
- Carpenter, G., Gillison, A. N. and Winter, J., DOMAIN: a flexible modelling procedure for mapping potential distributions of plants and animals. *Biodivers. Conserv.*, 1993, 2, 667–680.
- Stockwell, D. R. B. and Peters, D. P., The GARP modelling system: Problems and solutions to automated spatial prediction. *Int. J. Geogr. Inform. Syst.*, 1999, 13, 143–158.
- Hirzel, A. H., Hausser, J., Chessel, D. and Perrin, N., Ecologicalniche factor analysis: how to compute habitat-suitability maps without absence data? *Ecology*, 2002, 87, 2027–2036.
- Phillips, S. J., Anderson, R. P. and Schapire, R. E., Maximum entropy modelling of species geographic distributions. *Ecol. Model.*, 2006, **190**, 231–259.
- Elith, J. *et al.*, Novel methods improve prediction of species' distributions from occurrence data. *Ecography*, 2006, **29**, 129– 151.
- Srinivasulu, C., Srinivasulu, B., Deepak, V. and Thakur, S., *Xylophis captaini*. In IUCN 2013. IUCN Red List of Threatened Species. Version 2013.2; <u>www.iucnredlist.org</u>; accessed on 8 December 2013.

- Heyer, W. R., Donnelly, M. A., McDiarmid, R. W., Hayek, L.-C. and Foster, M. S., *Measuring and Monitoring Biological Diversity: Standard Methods for Amphibians*, Smithsonian Institution Press, Washington, DC, 1994, p. 364.
- Hansen, M., DeFries, R. S., Townshend, J. R. G., Carroll, M., Dimiceli, C. and Sohlberg, R. A., Global percent tree cover at a spatial resolution of 500 meters: first results of the MODIS Vegetation Continuous Fields Algorithm. *Earth Interact.*, 2003, 7, 1–15.
- Hijmans, R. J., Cameron, S. E., Parra, J. L., Jones, P. G. and Jarvis, A., Very high resolution interpolated climate surfaces for global land areas. *Int. J. Climatol.*, 2005, 25, 1965–1978.
- Boulenger, G. A., The Fauna of British India, including Ceylon and Burma. Reptilia and Batrachia, Taylor & Francis, London, 1890, p. 541.
- 16. Smith, M. A., *The Fauna of British India. Reptiles and Amphibia Vol. III: Serpentes*, Taylor and Francis, London, 1943, p. 583.
- 17. Ferguson, S. H., List of snakes taken in Travancore from 1888 to 1895. J. Bom. Nat. Hist. Soc., 1895, **10**, 68–77.
- Whitaker, R. and Captain, A., Snakes of India The Field Guide, Draco Books, Chengelpet, India, 2004, p. 481.

ACKNOWLEDGEMENTS. This study was funded by the Department of Biotechnology (DBT), Ministry of Science and Technology, Government of India. We thank the Principal Chief Conservator of Forests and Chief Wildlife Warden, Kerala and officials at Neyyar and Peppara Wildlife Sanctuaries for permission and logistic support. Director of SACON and colleagues at Kerala Forest Research Institute were helpful to this study at various levels. Review and comments on earlier drafts by Aaron Bauer, Villanova University, USA; Indarneil Das, Universiti Malaysia Sarawak, Malaysia; Kanto Nishikawa, Kyoto University, Japan and David Gower, The Natural History Museum, London helped us improve the quality of the manuscript very much. S. R. Chandramouli shared the GPS record of his observation from Vithura, Kerala. We thank our fellow researchers, Madhumita Panigrahi and Anoop Raj for their help during the fieldwork. We are also thankful to the locals of Podium and Bonacaud for assisting us in the field.

Received 26 March 2014; revised accepted 29 October 2015

doi: 10.18520/cs/v110/i5/908-912